

### E-Scooter Share Program Overview

Queens Community Board 7

January 31<sup>st</sup>, 2024



## Agenda

- 1. E-Scooter Share Introduction
- 2. Program Overview
- 3. Timeline



### **E-Scooter Share Introduction**



## What is E-Scooter Share?

- Network of shared e-scooters
  - Intended for point-to-point transportation
- Increased mobility
  - Additional transportation option
  - Convenient for trips that are too far to walk, but too short for the subway or a car
  - Connections to transit
- Flexibility
  - Vehicles are dockless, limiting infrastructure needs
  - Users find, unlock, and lock e-scooters through smartphone apps





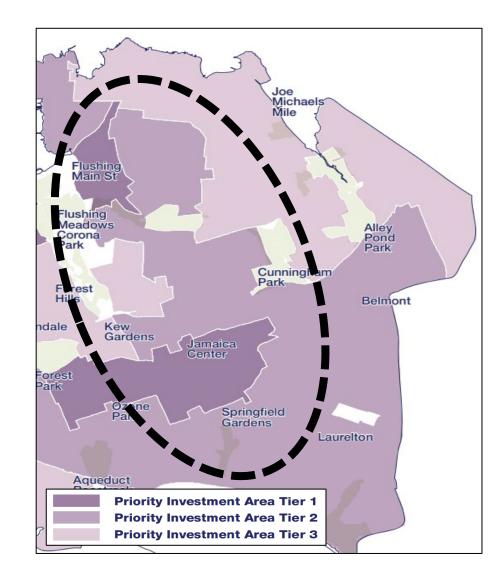
# **Advancing City Mobility Goals**

#### • PlaNYC 2023

- Plan states that NYC will cut transportation emissions in half by 2030 and achieve 80% sustainable mode share by 2050
- Plan will ensure NYC's streets provide a safe, clean, and livable environment, including:
  - Prioritize public transit, walking, and biking first
  - Ensure every New Yorker can access a bike or escooter

#### NYC DOT Streets Plan

- Plan identifies Priority Investment Areas to prioritize equity in transportation projects
- Based on three inputs: demographics, density, and previous levels of NYC DOT investment

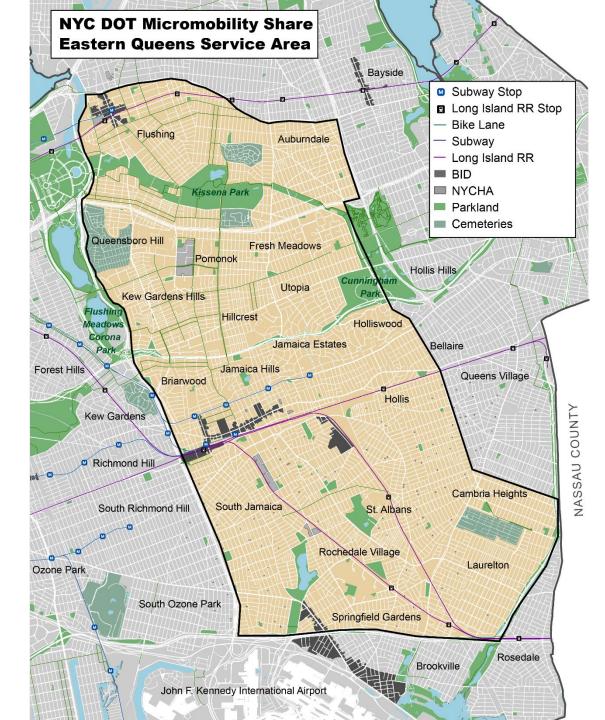


## **E-Scooter Share Timeline**

- August 2021 E-scooter share pilot launched in Phase 1 in the East Bronx with three operators (Bird, Lime, Veo)
- **November 2022** DOT released pilot evaluation report and began selection process for long-term program following the pilot
- Summer 2023 Pilot ends and three operators (Bird, Lime, Veo) continue service in the East Bronx
- Fall 2023 Outreach for Queens outreach begins as part of a long-term program, parking feedback portal opens
- Winter 2024 Present parking and program details to community stakeholders
  - **Spring/Summer 2024** Program launches in Queens

### Why Eastern Queens?

- Area: ~20 square miles
- Population: ~600,000
- Population Density: ~25,000 people / square mile
- Connections between major transportation and commercial hubs
- Key destinations include:
  - Downtown Flushing and Jamaica
  - Queens College, St. John's University, York College
  - Flushing Hospital, H&H Queens Hospital, NY Presbyterial Queens Hospital
  - Queens Botanical Gardens, Cunningham Park, Kissena Park, Citi Field
- Almost entirely in Tier 1 and 2 DOT Priority
   Investment Areas
- No existing micromobility share systems



### **Outreach for Queens Expansion**

#### Elected and Stakeholder Briefings

 25+ meetings with BIDs, community boards, civic associations, developments, council members, assembly members, hospitals, universities, and City agencies

#### On-street outreach

- 180+ conversations at Flushing and Jamaica Central Libraries
- Majority of Flushing participants were Chinese-speaking residents (all materials available in Chinese and Korean)
- Majority of residents supportive, expecting to benefit from shorter commutes and affordability options
- Online Feedback Portal
  - Launched October 2023
  - 225+ comments





### **Program Overview**



### **Standard Vehicles**



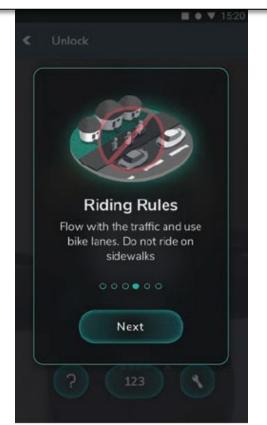
## How to Ride

#### Get Ready to Ride

Download the app

Register with ID & payment information

Take in-app safety training and complete safety quiz

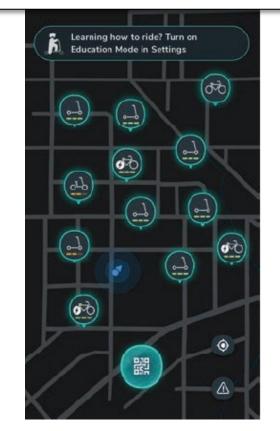


#### Find an E-Scooter

Find an e-scooter in the app

Unlock the e-scooter by scanning a QR code on the vehicle

Ride the e-scooter as you would ride a bicycle



#### **End Your Trip**

Park the scooter in either a designated parking corral or on the sidewalk out of the path of travel

Follow in-app directions for locking the e-scooter



# Pricing

Regular Price	BIRD	🛞 Lime	veo
Cost to Unlock	\$1	\$1	\$1
Additional cost / minute	\$0.42	\$0.42	\$0.39
<b>Discounted Price</b>	\$5 per month for unlimited 45- minute rides, \$0.39 / minute afterwards	1 free 30-minute ride / day, \$0.04 / minute afterwards	\$5 per month for 1 free 30- minute ride / day, \$0.20 / minute afterwards
Eligibility	<ul> <li>NYCHA residents</li> <li>Fair Fare recipients</li> <li>SNAP recipients</li> <li>WIC recipients</li> <li>WIC recipients</li> <li>Members of National Credit Union Administration</li> <li>Medicaid/Medicare</li> <li>Reduced-rate utility bill</li> <li>Senior citizens</li> <li>Veterans</li> <li>Pell Grant recipients</li> <li>Employees of pre- approved non-profits</li> </ul>	<ul> <li>SNAP recipients</li> <li>WIC recipients</li> <li>NYCHA residents</li> <li>Medicaid</li> <li>Reduced-rate utility bill</li> <li>Fair Fare recipients</li> <li>Social security supplemental income</li> <li>Pell Grant recipients</li> </ul>	<ul> <li>SNAP recipients</li> <li>NYCHA residents</li> </ul>

# **Equity & Accessibility**

- Require all operators to provide accessible scooter devices for residents with ambulatory disabilities
- Require all operators to host monthly community engagement events to promote discounted pricing and accessible vehicles
- Provide promotional materials in multiple languages
- Contract includes worker and user protections





# Safety Program

- Mandatory age verification and in-app safety quiz for new riders
- Beginner Mode: first 3 trips speed-limited at 10mph and cannot start in overnight hours
- Helmet give-away and in-person lessons every month
- Rider accountability and account sharing prevention
- DOT Safety Committee meets regularly with companies and amends contract safety requirements as needed





# **Operations & Enforcement**

- DOT conducts comprehensive oversight and enforces program rules
- Enforcement tools include:
  - Slow zones
  - No ride zones
  - No parking zones
  - Service area borders
  - Temporal restrictions





# **Mandatory Parking Corrals**

- Parking corrals minimize sidewalk clutter on busy corridors
- Riders may not end trip in these corridors unless escooter is inside a corral
- Corral locations selected by DOT with community input
- Corrals hold 10-15 shared e-scooters and are 15' x 6' (sidewalk) and 20' x 7' (roadbed)
- All adjacent property owners and community stakeholders notified of corral plans before installation
- DOT recorded 90% compliance in corral zones during the first 18 months of service in the East Bronx





# **Free-Floating Parking Zones**

- Outside of corral corridors, riders may park e-scooter in the sidewalk furniture zone
- Riders may not:
  - Block the pedestrian path of travel (including pedestrian ramps)
  - Block driveways or curb cuts
  - Park in the roadbed or on private property
- Operators must rectify improperly parked e-scooters
- Improperly parked e-scooters can be reported directly to companies or 311

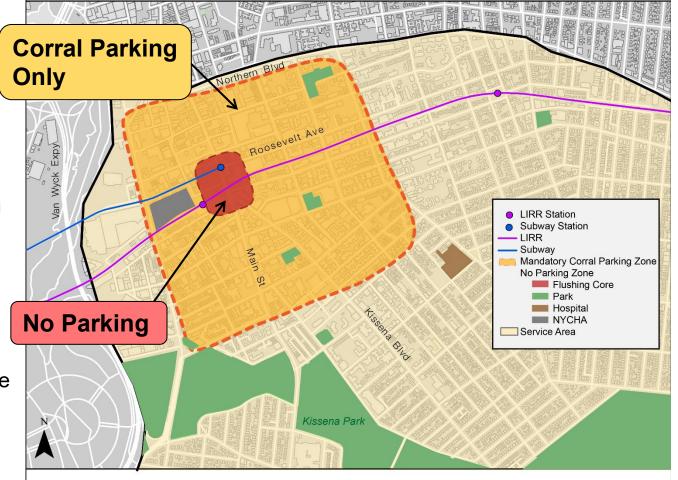


# **Preliminary Proposal for Downtown Flushing**

#### Corral-Only Parking Zone

- Riders will not be able to park or end their trip outside of designated corrals in the zone
- Anticipate approximately 40 corrals in Downtown Flushing
- Corrals create reliability and predictability for riders and non-riders alike
- Option to add additional corral zones following program launch
- Sidewalk Riding Detection Zone
  - GPS enforcement of sidewalk riding riders who attempt to ride on the sidewalk in the zone will receive alerts and e-scooter will slow

#### **Possible Parking Solutions in Flushing**



### **Next Steps**



## **Timeline to Launch**

#### • Winter & Spring 2024: Pre-Launch Plans

- Briefings with elected officials, Community Boards, and other community stakeholders (including BIDs, universities, hospitals, community groups, and other city agencies)
- Present corral parking locations and program details to elected officials, Community Boards, and other community stakeholders
- Send corral parking notifications to adjacent property owners and key stakeholders
- Spring/Summer 2024: Post-Launch
  - Daily on-street outreach and education at key destinations and corrals
  - Promote program and highlight discount pricing options via social media and through stakeholders



**Thank you! Questions?** 

